



EXPLORE EARTH

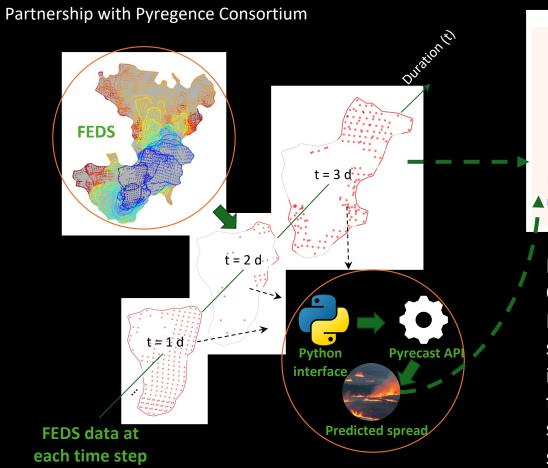
YOUR HOME, OUR MISSION

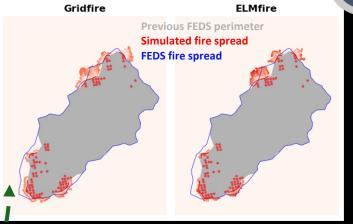
Earth Information System (EIS)

Monthly Highlights
March 2024



Systematic Fire Spread Model Evaluation & Optimization





In partnership with the Pyregence Consortium, we've developed the Pyrecast API — a web-based fire spread simulation system. This innovation integrates with the FEDS fire tracking database, enabling a systematic assessment of fire simulations under varied conditions.

EIS Fire Supports Indonesian Stakeholders







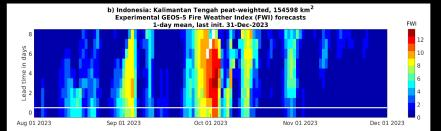


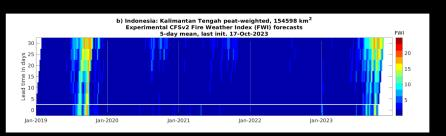
Low visibility at Palangka Raya, October 10 % Mr. Guswanto, Deputy for Meteorology, BMKG



Indonesian peat fires returned during the 2023 El Niño

EIS Fire shared NRT FEDS fire event information and forecasts of Fire Weather Index (FWI) with colleagues at Badan Meteorologi, Klimatologi, dan Geofisika (BMKG) and the Indonesian Ministry of Environment and Forestry





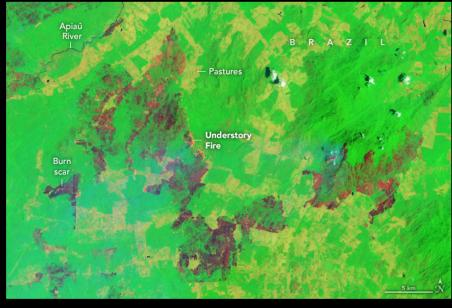
Forecast "chiclet" plots of FWI forecast Solid color vertical line = perfect forecast GEOS-based FWI forecasts have a high-bias, but with strong differentiation between low and high FWI at 8-day lead times (top).

There was strong differentiation in subseasonal (30-day) FWI forecasts between 2023 and the three quiet years prior (bottom).

EIS Monitoring 'Megafires' in Roraima, Brazil







El Niño drought conditions have allowed forest fires to spread for months in the northern Amazon. ElS is providing fire tracking data through the Amazon Dashboard and VIIRS candidate fires to fire managers and Embrapa scientists in Roraima.



EIS Engagement and Outreach Activities

Organization/ Meeting	Date(s)/Location	Thematic Area	Activity/ Outcome
Tropical forest fires: an integrated view to avoid the tipping point	Mar 25-28, Yale University	Fire	Presentation
WMO meeting of the expert team on operational hydrology	Mar 5, Virtual	Freshwater	Discussion of ongoing efforts on water cycle monitoring and forecasting
Meeting with EPA ORD and Gulf of Mexico Hypoxia Task Force	Mar 25, Virtual	Freshwater	Discussion of ongoing efforts in water quality modeling